RESOLUTION #4-2015

Resolution offered by the Land Records Committee.

 $\begin{array}{c}
 1 \\
 2 \\
 3 \\
 4 \\
 5 \\
 6 \\
 7 \\
 8 \\
 9 \\
 10 \\
 \end{array}$

Resolved by the Board of Supervisors of Oneida County, Wisconsin:

WHEREAS, the parcels identified in Exhibit A listed below have been offered for public sale pursuant to the procedures in Chapter 18 of the General Code of Oneida County, WI; and,

WHEREAS, the Land Records Committee has determined it would be in the best interest of Oneida County to convey the parcels by quit claim deed to the successful bidder listed in Exhibit A.

NOW, THEREFORE, BE IT RESOLVED, that the Board of Supervisors of Oneida County hereby approve the sale of the parcels listed in Exhibit A below to the successful bidder listed and with any condition or terms listed in Exhibit A; and,

BE IT FURTHER RESOLVED, that upon receipt of the bid amount and recording fee from the successful bidder listed in Exhibit A, the County Clerk is authorized to sign and place the county seal upon a quit claim deed for the parcel listed in Exhibit A; and,

BE IT FURTHER RESOLVED, that the County Treasurer is authorized and instructed to assign to the successful bidder, at the time of issuance of the quit claim deed, all county certificates on the property sold.

Vote Required: Majority = 2/3 Majority = ³ / ₄ Majority =	
The County Board has the legal authority to adopt: Yes No as reby the Corporation Counsel,	
Approved by the Land Records Committee this 13th th day of January, 2015.	
Consent Agenda Item:XYESNO	
Offered and passage moved by:Supervisor	
Supervisor	_
Supervisor	_
Supervisor	
Supervisor	

68 69	See Exhibit A next pages		
67	Mary Bartelt, County Clerk	David Hintz, County Board Chair	
65 66			
64	Defeated		
62 63	by the County Board of Supervisors this	day	, 2015.
61			
59 60	Adopted		
58	Abstain		
57			
55 56	Absent		
54	Nays		
52 53	Ayes		
50	A		

EXHIBIT A

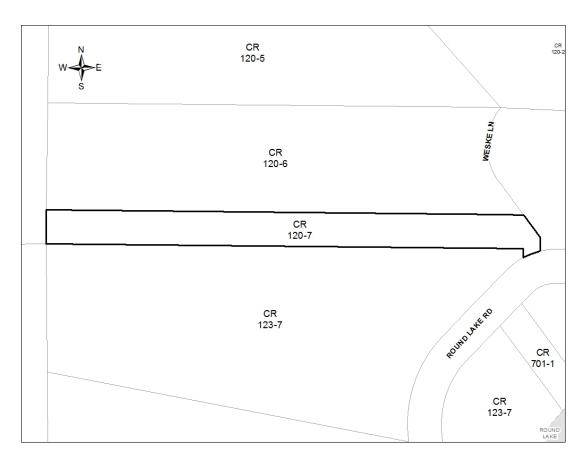
- 72 73 Parcel Identification Number: CR 120-7, Town of Crescent
- Accepted Bid Amount: \$8,001.00 plus \$30.00 recording fee.
- 74 Successful Bidder: Dennis Detienne and Judy Detienne, as joint tenants.
- 75 12851 Hickory Branch RD, Santa Ana CA 92705
- 76 **Description:**

70

71

85

- 77 Outlot 1, Oneida County Certified Survey Map Volume 11, Pages 2756 & 2756A recorded in
- 78 Oneida County Wis Register of Deeds, Document # 561520 being located in the SW ¼ of
- 79 the NW ¼, and the NW ¼ of the SW ¼, Section 9, Township 36 North, Range 8 East.
- 80 Together with a non-exclusive easement for ingress, egress and utility purposes as shown 81 on said Certified Survey Map.
- 82 Said Outlot 1 to be attached to parcel identification number CR 103.
- 83 Subject to easement, restriction, reservations and rights-of-way of record or in use by 84 others.



89 Parcel Identification Number: NE 401-9C, Town of Newbold

90 Accepted Bid Amount: \$40,133.33 plus \$30.00 recording fee.

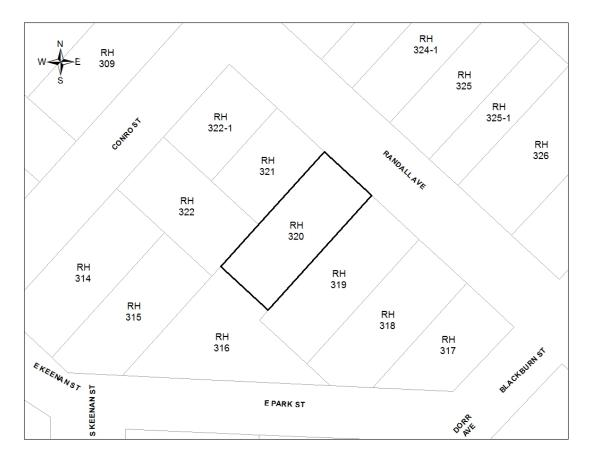
- 91 **Successful Bidder:** Alois Lis and Dorothea H Reis, as joint tenants.
- 92 4770 Highway 47, Rhinelander WI 54501
- 93 **Description**:
- 94 The South 225 feet of Government Lot 6, Section 36, Township 37 North, Range 8 East, 95 excepting therefrom the south 100 feet and excepting Highway 47 right-of-way.
- 96
- Reserving to the grantee and all subsequent owners of the South 100 feet of Government
 Lot 6, Section 36, Township 37 North, Range 8 East, the right of ingress and egress over
 the existing road.
- 100 Subject to easement, restriction, reservations and rights-of-way of record or in use by 101 others.
- 102



 $\begin{array}{c} 103 \\ 104 \end{array}$

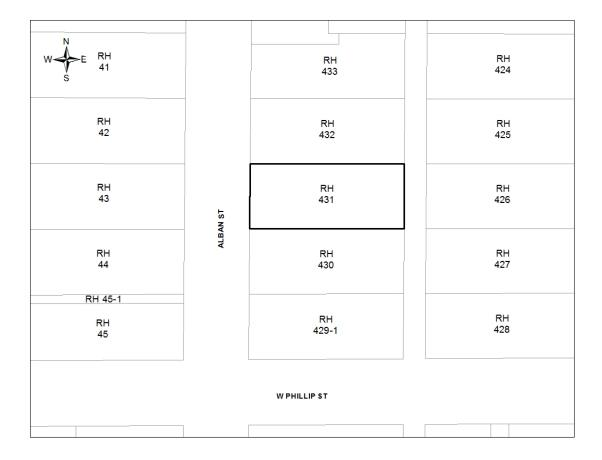
105 Parcel Identification Number: RH 320, City of Rhinelander

- 106 Accepted Bid Amount: \$11,777.77 plus \$30.00 recording fee.
- 107 Successful Bidder: Michael D Denis and Mary C Denis, as joint tenants.
- 108 23 W Keenan ST, Rhinelander WI 54501
- 109 **Description:**
- 110 Lot 8 of Block 14 of the First Addition to Rhinelander, except that part of said lot bounded by
- 111 a line beginning at the Southwest corner of said Lot 8 between Lots 8 & 9, running thence
- 112 Southeast on the line between Lots 8 & 3 to the corner of Lots 7 & 8; thence Northeast on
- 113 the line between Lots 7 & 8, 12 feet; thence Northwesterly parallel to the line between Lots 3 114
- & 8 to the line between Lots 8 & 9; thence to the place of beginning, according to the
- 115 recorded Plat thereof.
- 116 Being in Oneida County, Wisconsin.
- 117 Subject to easement, restriction, reservations and rights-of-way of record.
- 118



123 Parcel Identification Number: RH 431, City of Rhinelander

- 124 Accepted Bid Amount: \$4,650.00 plus \$30.00 recording fee.
- 125 **Successful Bidder:** Jessica Rappley and Jason Belohlav, as joint tenants.
- 126 322 Alban ST, Rhinelander WI 54501
- 127 **Description**:
- Lot No. 9 of Block No. 12 of the Second Addition to the Village (now City) of Rhinelander,
- 129 according to the recorded plat thereof, Oneida County, Wisconsin.
- 130 Subject to easement, restriction, reservations and rights-of-way of record.
- 131



133 Parcel Identification Number: RH 696, City of Rhinelander

134 Accepted Bid Amount: \$23,513.00 plus \$30.00 recording fee.

135 **Successful Bidder:** Ardena M Grant and Kenneth G Grant, husband and wife as joint tenants. 127 E Leland ST, Lanark, IL 61046

- 137 **Description:**
- Lot No. 15 of Block No. 9 of the plat of S.H. Alban's Addition to the Village (now City) of
- Rhinelander, according to the recorded Plat thereof. Said Plat is part of the SW ¼ SE ¼
- and the E ½ of the SE ¼ Section 31, Township 37 North, Range 9 East.
- 141 Being in Oneida County, Wisconsin.
- 142 Subject to easement, restriction, reservations and rights-of-way of record.
- 143

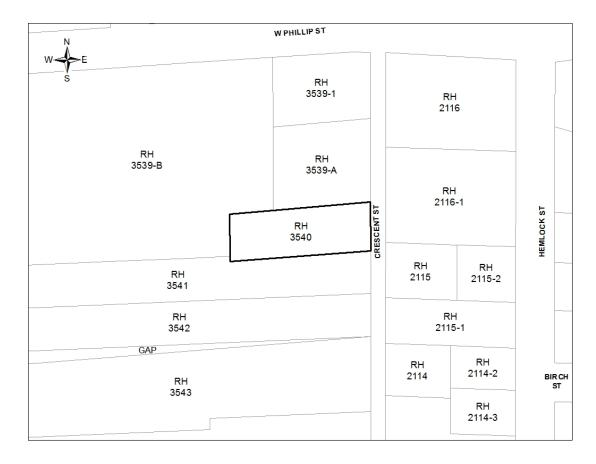


147 Parcel Identification Number: RH 3540, City of Rhinelander

- 148 Accepted Bid Amount: \$15,860.13 plus \$30.00 recording fee.
- 149 Successful Bidder: Louisa Unruh, 916 Wabash, Rhinelander WI 54501

150 Description:

- Lot 3 of the Assessor's Plat Number One located in the SE ¼ of the NE ¼, Section 1,
- 152 Township 36 North, Range 8 East, according to the recorded Plat thereof.
- 153 Being in Oneida County, Wisconsin.
- 154 Subject to easement, restriction, reservations and rights-of-way of record.
- 155



159 Parcel Identification Number: MI 1813-10, Town of Minocqua

160 Accepted Bid Amount: \$251.00 plus \$30.00 recording fee.

161 Successful Bidder: Nicholson Investments LLC

162 W30857010 County Road I, Mukwonago WI 53149

163 Description:

164 A parcel of land in Government Lots 3 and 4, Section 19, Township 39 North, Range 5 East, 165 more particularly described as follows:

166 Commencing at the corner common to Sections 19,24,25 and 30, marked by a capped 167 aluminum monument; thence N. 00º 46' 59" E., for a distance of 1135.70 feet along the line 168 common to Sections 19 and 24 to the PLACE OF BEGINNING, marked by an iron pipe. 169

Thence continuing N. 00º 46' 59" E., for a distance of 399.49 feet along said line common to Sections 19 and 24 to an iron pipe at the southwest corner of that parcel of land described in Document No. 576318; thence N. 90° 00' 00" E., for a distance of 6.48 feet along the south line of said parcel described in Document No. 576318 to an iron pipe on the westerly right of way line of Squirrel Lake Road; thence along said right of way line, along a curve to the left, having a radius of 340.82 feet and an arc length of 82.98 feet, being subtended by a chord of S. 00° 24' 20"W., for a distance of 82.78 feet along said right of way line to an iron pipe; thence S. 06º 34' 10"E., for a distance of 307.34 feet along said right of way line to an iron pipe; thence S. 76º 17' 00"W., for a distance of 47.88 feet to the place of beginning.

Less and except that portion in Government Lot 4, Section 19, Township 39 North, Range 5 East.

- 181 182

170

171

172

173

174 175

176

177

178

179

180

Parcel to be attached to MI 1813-9.

