## **RESOLUTION # 48-2015**

Resolution offered by the Land Records Committee.

 $\begin{array}{c}
 1 \\
 2 \\
 3 \\
 4 \\
 5 \\
 6 \\
 7 \\
 8 \\
 9 \\
 10 \\
\end{array}$ 

## Resolved by the Board of Supervisors of Oneida County, Wisconsin:

WHEREAS, the tax foreclosed parcels identified in Exhibit A listed below have been offered for public sale pursuant to the procedures in Chapter 18 of the General Code of Oneida County, WI; and,

WHEREAS, the Land Records Committee has determined it would be in the best interest of Oneida County to convey the parcels by quit claim deed to the successful bidders listed in Exhibit A.

**NOW, THEREFORE, BE IT RESOLVED,** that the Board of Supervisors of Oneida County hereby approve the sale of the parcels listed in Exhibit A below to the successful bidders listed and with any condition or terms listed in Exhibit A; and,

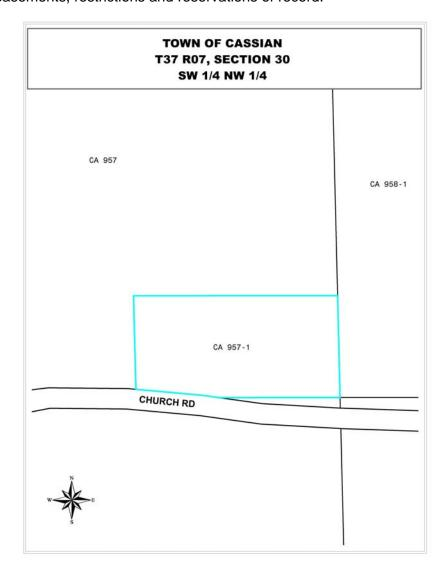
**BE IT FURTHER RESOLVED,** that upon receipt of the bid amount and recording fee from the successful bidders listed in Exhibit A, the County Clerk is authorized to sign and place the county seal upon a quit claim deed for the parcels listed in Exhibit A; and,

**BE IT FURTHER RESOLVED,** that the County Treasurer is authorized and instructed to assign to the successful bidder, at the time of issuance of the quit claim deed, all county certificates on the property sold.

Vote Required: Majority = 2/3 Majority = <sup>3</sup> / <sub>4</sub> Majority =
The County Board has the legal authority to adopt: Yes No as reviewed by the Corporation Counsel,, Date:, Date:,
Approved by the Land Records Committee this 9 <sup>th</sup> day of June, 2015.
Consent Agenda Item:X_YESNO
Offered and passage moved by:Supervisor
Supervisor
Supervisor
Supervisor
Supervisor

Ayes		
Nays		
Absent		
Abstain		
Adopted		
by the County Board of Supervisors this	day	, 201
Defeated		
Mary Bartelt, County Clerk	David Hintz, County Board Chair	
See Exhibit A next pages		

70 71	ΕΧΗΙΒΙΤ Α
72	Parcel Identification Number: Town of Cassian, CA 957-1
73	Accepted Bid Amount: \$21,000.00
74	Successful Bidder: Ian Kilawee, 7581 Clear Lake RD, Rhinelander WI 54501.
75	<b>Description:</b> A parcel of land in the Southwest Quarter of the Northwest Quarter (SW <sup>1</sup> / <sub>4</sub>
76	NW ¼) of Section 30, Township 37 North, Range 7 East, Oneida County WI and more
77	particularly described as follows:
78	Commencing for the point of beginning at the Southeast corner of the Southwest Quarter of
79	the Northwest Quarter (SW 1/4 NW 1/4), of Section 30, Township 37 North, Range 7 East;
80	thence proceeding westerly along the south boundary line of said forty a distance of 660 feet
81	to a point; thence proceeding northerly on a line parallel with the easterly boundary line of
82	said forty a distance of 330 feet to a point; thence proceeding easterly parallel to the
83	southerly boundary line of said forty a distance of 660 feet to a point on the easterly
84	boundary line of said forty; thence southerly along the easterly boundary line of said forty a
85	distance of 330 feet to a point and the Place of Beginning.
86	Subject to easements, restrictions and reservations of record.

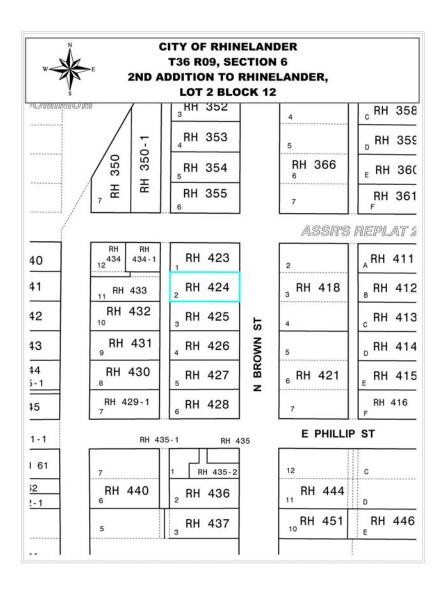


- 88 Parcel Identification Number: Town of Pine Lake, pt of PL 42-1
- 89 Accepted Bid Amount: \$2,500.00
- 90 Successful Bidder: Joseph S Blaser and Rebecca R Blaser, Husband & Wife, as joint 91 92 93 tenants, 5226 River RD, Rhinelander, WI 54501.
- Description: A parcel of land located in the Southwest Quarter of the Southwest Quarter
- (SW <sup>1</sup>/<sub>4</sub> SW <sup>1</sup>/<sub>4</sub>) of Section 3, Township 37 North, Range 8 East, Oneida County WI, that lies
- 94 33' east of and parallel to the centerline of River Road of the following described parcel:
- 95 Starting in the northwest corner as the Place of Beginning; thence east 208 feet along the
- 96 north line; thence south for a distance of 208 feet to a point; thence west 208 feet along a
- 97 line; thence north 208 feet to the Point of Beginning.
- 98 Subject to easements, restrictions and right-of-way of record.
- <u>9</u>9

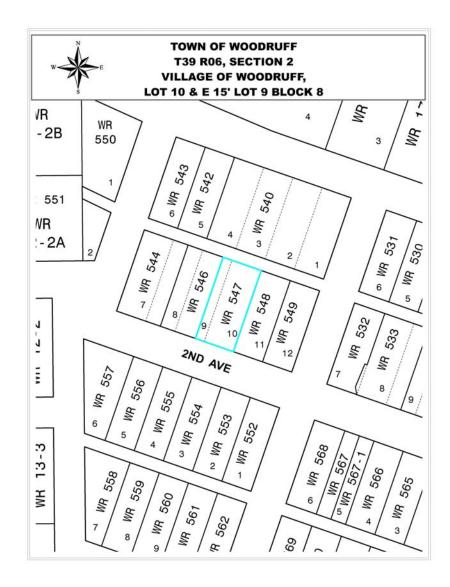


100

- **Parcel Identification Number:** City of Rhinelander, RH 424
- 102 Accepted Bid Amount: \$8,202.13
- **Successful Bidder:** John Schmitz and David Schmitz, as tenants in common, 131 Randall AVE, Rhinelander WI 54501.
- **Description:** Lot 2 Block 12 of the Second Addition to Rhinelander, according to the
- 106 recorded plat thereof. Being in Oneida County, Wisconsin.



- 109 Parcel Identification Number: Town of Woodruff, WR 547
- 110 Accepted Bid Amount: \$52,100.00
- 111 **Successful Bidder:** Joseph Gerard Stransky and Barbara Ann Barley Stransky, as joint tenants, 3150 Sunnyside ST, Stoughton, WI 53589.
- **Description:** Lot 10 of Block 8 and the East 15 feet of Lot 9 of Block 8 of the Village of
- 114 Woodruff, according to the recorded plat thereof. Being in Oneida County WI.
- 115



116

- 117 **Parcel Identification Number:** Town of Cassian, CA 980-1
- 118 Accepted Bid Amount: \$100.00
- 119 **Successful Bidder:** Anita M Childrey, 3808 Pine Crest LN, Harshaw, WI 54529
- 120 **Description:** That part of the West 66.0' of the North 375.00' of the Northeast ¼ of the
- 121 Southeast ¼ of Section 31, Township 37 North, Range 7 East, that lies 33' north of the
- 122 centerline of Pine Crest Lane being in Oneida County Wisconsin.
- 123 Subject to easements of record or in use by others.
- 124 Said parcel to be included with lands owned by grantee in the SW-NE and SE-NE of Section
- 125 31, Township 37 North, Range 7 East, and not to be conveyed separately without
- 126 compliance with Oneida County Planning and Zoning Subdivision Ordinance.
- 127 128

